



ASX Announcement 08 August 2023

KINGSROSE IDENTIFIES STRONGLY CONDUCTIVE ZONES IN GEOPHYSICS AT THE RÅNBOGEN PROSPECT, RÅNA NICKEL-COPPER-COBALT PROJECT, NORWAY

Kingsrose Mining Limited (ASX: KRM) (**Kingsrose** or **Company**) is pleased to announce completion of the acquisition and interpretation of magnetotelluric (SPARTAN MT) geophysical surveys at the Rånbogen area within the Råna Project, Norway (Figures 1 and 2).

Highlights

- SPARTAN MT is a geophysical method used to survey the electrical resistivity of rocks at depth. At Råna, Kingsrose is looking to identify areas of low resistivity (high apparent conductivity) which may represent highly conductive sulphide nickel-copper-cobalt mineralisation.
- Four discrete, strong apparent conductivity anomalies have been modelled at the Rånbogen prospect over a strike length of 1.8 kilometres:
 - Three of the anomalies (Targets "Rånbogen 01", "Rånbogen 02" and "Rånbogen 04") are hosted within pyroxenite and peridotite lithologies of the Råna intrusion. These lithologies are highly resistive and therefore the conductive responses have a higher likelihood of being associated with sulphide mineralisation.
 - One of the anomalies ("Rånbogen 03") is a steeply south dipping, very strong conductor located at the basal contact between the intrusion and footwall gneiss which is known in areas to contain conductive graphitic rock units. The location at the base of the intrusion is also a highly prospective setting for the accumulation of massive sulphides.
 - Where the conductive anomalies extend to surface, they display a strong correlation with coincident nickel-copper mineralised massive and disseminated sulphide identified by historical rock chip sampling (Figure 3).
 - Target "Rånbogen 02" correlates well with historical drilling on the northern margin of the conductive anomaly which returned a best intercept of 17.5 metres @ 0.53 % Ni, 0.12 % Cu, and 0.05 % Co from 101 metres (SH004), including 2.5 metres @ 1.13 % Ni, 0.24 % Cu, and 0.10 % Co (see ASX announcement dated 18 January 2023).
 - Ground-based and downhole electromagnetic (EM) surveys to aid detailed drill targeting are in progress at Rånbogen.
 - The drill rig will be switched to a helicopter portable system in early August and transferred from the Bruvann Mine area to Rånbogen to test these conductive targets.

Andrew Tunningley, Kingsrose Head of Exploration, commented "Three of the four conductive bodies identified from the SPARTAN MT data are coincident with mineralised massive to disseminated sulphide rock chip samples at surface and all four conductive bodies are hosted within, or at the base of, the intrusion, spatially associated with peridotite and pyroxenite units. These targets are therefore highly prospective, with limited historical drilling that intercepted broad zones of disseminated mineralisation near surface and higher grade, narrow sub-intervals associated with massive sulphide."



Fabian Baker, Kingsrose Managing Director, adds "Our exploration team is bringing a fresh approach to exploration at Råna, utilising modern understanding of nickel sulphide deposit models and geophysical techniques never employed on the project before. Exploration is continuing to generate compelling targets and with a drill rig currently on site we look forward to testing several priority areas during the Norwegian summer."

Discussion of Results

Rånbogen is located at the northern part of the Råna intrusion (Figure 1), at the contact between footwall gneiss and a complex zone of peridotite, pyroxenite and gabbronorite at the deeper parts of the intrusion. The intrusion strikes east-west and dips moderately to the south-southeast. Laterally extensive zones of narrow, elongate xenoliths of gneiss are mapped from east to west at a transition zone between lower ultramafic dominant units into upper gabbronorite dominant units, inferred as a palaeo-roof pendant which formed part way through the intrusion's evolution.

Mineralisation is mainly hosted in the peridotite and pyroxenite units, comprising disseminated pyrrhotitepentlandite-chalcopyrite with one to three metre thick zones of massive sulphide. Localised concentrations at the contacts between intrusive rocks and gneiss xenoliths are also observed. Massive sulphide zones occur in outcrop and historical drill core, striking east-west over at least 100 metres and plunging southeast to depth where mineralisation is open.

The MT survey was designed to model conductive zones associated with outcropping mineralisation to depth for drill targeting, as well as to identify blind conductive zones which have potential to host massive sulphide mineralisation. Four conductive zones are observed in the MT data (Figure 2), largely coinciding with mineralised rock chip samples at surface and proximal to historical mineralised drill intercepts. Similarly to Bruvann (see ASX announcement dated 21 July 2023), mineralisation is observed at the steep gradients between moderately and strongly conductive anomalies:

- Rånbogen 01: A complex 470 by 400 metre, roughly circular anomaly in plan view which dips moderately southeast to at least 300 metres down dip. Massive sulphide nickel-copper mineralisation is observed in outcrop on the northeastern and southeastern margins of the anomaly, which is undrilled (Figure 3).
- 2. Rånbogen 02: An ovoid, 400 by 200 metre, east-west striking anomaly at the southern margin of the survey area. Historical drill holes were collared on the northern margin of the anomaly. Kingsrose considers that the historical holes were drilled sub-optimally relative to the orientation of the anomaly. Several historical holes intercepted significant mineralisation with a highlight intercept of 17.5 metres @ 0.53 % Ni, 0.12 % Cu, 0.05 % Co from 101 metres (SH004), including 2.5 metres @ 1.13 % Ni, 0.24 % Cu, 0.10 % Co (see ASX announcement dated 18 January 2023). The mineralisation here is open along strike and down dip.
- 3. **Rånbogen 03**: An east-west, 300 by 100 metre anomaly with a very steep gradient, open to the north and located at the contact between basal peridotite and footwall gneiss. This is undrilled and with little outcrop.
- 4. Rånbogen 04: An elongate, 800 by 130 metre, moderately conductive anomaly with a central, deeper, strongly conductive core over 300 by <100 metres. The anomaly is coincident with gabbronorite at surface crosscut by strongly oxidised <0.5 metre thick veins with up to 0.37 % Ni</p>



and 0.32 % Cu in historical rock chip samples (see ASX announcement dated 18 January 2023). The anomaly is immediately east and along strike from a mapped peridotite sill.

A follow up ground-based EM survey combined with attempted downhole EM of historical holes (depending upon the state of these holes) is currently in progress to further define conductive zones prior to drill testing. Drilling at Bruvann is underway and will transition to a helicopter portable rig in early August to allow drilling at Rånbogen to commence.



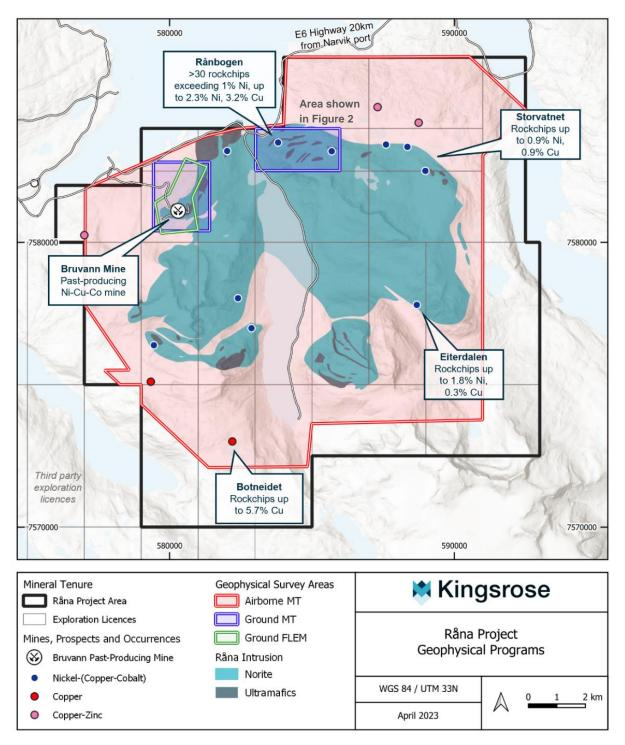


Figure 1: Råna Project area and location of 2023 geophysical programs



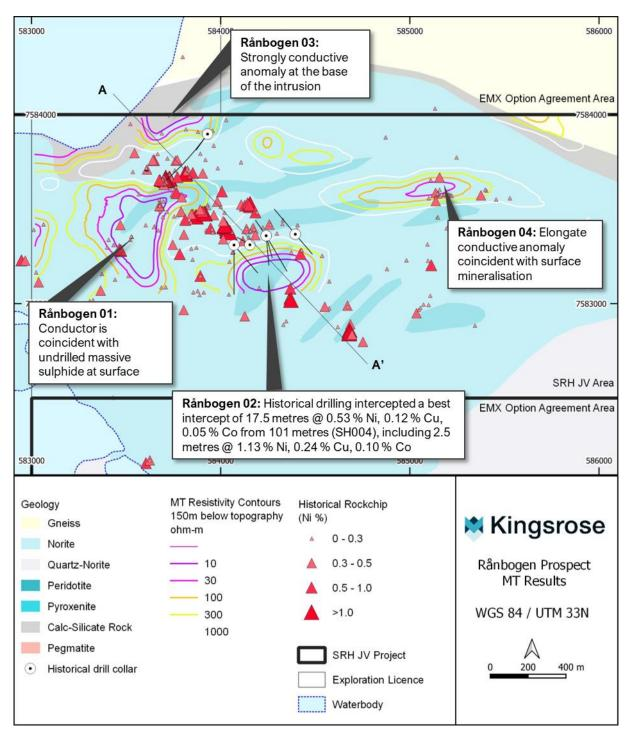


Figure 2: Map showing priority exploration targets at the Rånbogen prospect, Råna Project



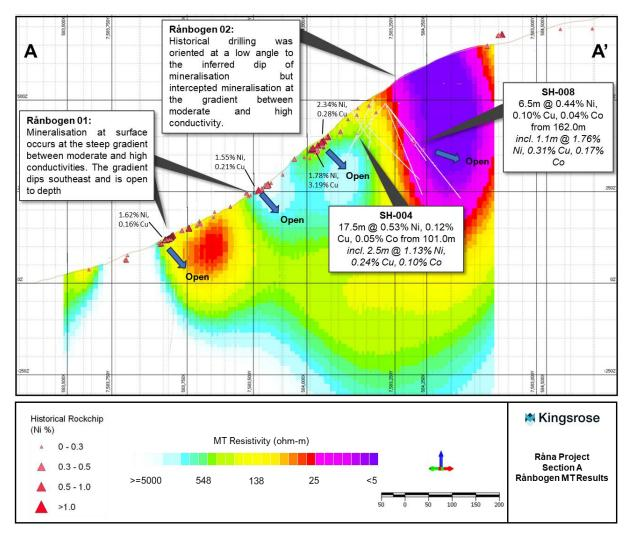


Figure 3: Section A-A' (100 m wide section) showing mineralised massive sulphide at surface and in historical drillholes located at the MT gradient of moderate to high conductivity, Targets Rånbogen 01 and Rånbogen 02, Råna Project.



- ENDS -

This announcement has been authorised for release to the ASX by the Board.

For further information regarding the Company and its projects please visit www.kingsrosemining.com

For more information please contact:

Fabian Baker Managing Director +61 8 9389 4494 info@kingsrose.com

About Kingsrose Mining Limited

Kingsrose Mining Limited is a leading sustainability-conscious and technically proficient mineral exploration company listed on the ASX. The Company has a discovery-focused strategy, targeting the acquisition and exploration of critical mineral deposits having Tier-1 potential. This has resulted in the acquisition of, or joint venture into, the Råna nickel-copper-cobalt, Penikat PGE and Porsanger PGE-nickel-copper projects in Finland and Norway. Additionally, Kingsrose has been selected for the first cohort of the BHP Xplor exploration accelerator program which commenced in January 2023.

Forward-looking statements

This announcement includes forward-looking statements, including forward looking statements relating to the future operation of the Company. These forward-looking statements are based on the Company's expectations and beliefs concerning future events. Forward-looking statements are necessarily subject to risks, uncertainties and other factors, many of which are outside the control of the Company and which could cause actual results to differ materially from such statements. The Company makes no undertaking to subsequently update or revise the forward-looking statements made in this announcement to reflect the circumstances or events after the date of this announcement.

You are strongly cautioned not to place undue reliance on forward-looking statements.

Competent Person's statement

The information in this report that relates to Exploration Results is based on information compiled under the supervision of Andrew Tunningley, who is a Member and Chartered Professional (Geology) of the Australasian Institute of Mining and Metallurgy and is Head of Exploration for Kingsrose Mining Limited. Mr Tunningley has sufficient experience that is relevant to the style of mineralisation and type of deposit under consideration and to the activity which he is undertaking to qualify as a Competent Person as defined in the 2012 Edition of the "Australasian Code for Reporting Exploration Results, Mineral Resources and Ore Reserves." Mr Tunningley consents to the inclusion in this report of the matters based on his information in the form and context in which it appears.



Appendices

JORC Code Table 1 for the Råna Project



Appendix 1 – JORC Code Table 1 for the Rånbogen Project

Section 1 Sampling Techniques and Data

(Criteria in this section apply to all succeeding sections)

Criteria	JORC Code explanation	Commentary
Sampling techniques	 Nature and quality of sampling (eg cut channels, random chips, or specific industry standard measurement tools appropriate to the minerals under investigation, such as down hole gamma sondes, or handheld XRF instruments, etc). These examples should not be taken as limiting the broad meaning of sampling. Include reference to measures taken to ensure sample representivity and the appropriate calibration of any measurement tools or systems used. Aspects of the determination of mineralization that are Material to the Public Report. In cases where 'industry standard' work has been done this would be relatively simple (eg 'reverse circulation drilling was used to obtain 1m samples from which 3kg was pulverised to produce a 30g charge for fire assay'). In other cases more explanation may be required, such as where there is coarse gold that has inherent sampling problems. Unusual commodities or mineralisation types (eg submarine nodules) may warrant disclosure of detailed information. 	 Historical Drilling Historical drilling results from Outokumpu Oy and Scandinavian Highlands AS relate to split drill core. This work was not completed under the supervision of the CP and measures taken to ensure sample representivity and appropriate calibration of equipment are not known. Historical drill core sampling is observed to have been completed at semi-regular downhole intervals with breaks at major changes in lithology and mineralisation styles. Sample intervals from Outokumpu drilling range from 0.02 to 55.2 meters, with an average sample interval of 1.75 metres. Sample intervals from Scandinavian Highlands AS drilling range from 0.13 to 4.00 meters, with an average sample interval of 1.73 metres. One half of the split core was sampled and one half was retained in the core box. The samples were submitted for crushing and pulverising prior to analysis. Outokumpu assayed rocks at Outokumpu's Geoanalytical laboratory in Finland as well as the onsite Nikkel Og Olivin laboratory. Samples were analysed for total nickel using unspecified acid digestion methods (Ekberg, 1997, NGU report No. 5508). Magnetotelluric Data Magnetotelluric data acquisition was conducted by Quantec Geoscience Ltd using their SPARTAN BB MT system. A remote base station was installed to provide background data and ensure high quality data collection.
Drilling techniques	 Drill type (eg core, reverse circulation, open-hole hammer, rotary air blast, auger, Bangka, sonic, etc) and details (eg core diameter, triple or standard tube, depth of diamond tails, face- sampling bit or other type, whether core is oriented and if so, by what method, etc). 	 Historical Drilling Historical drilling by Outokumpu Oy was between 32 and 36 mm diameter core drilling. Drill core was not orientated. Historical drilling by Scandinavian Highlands AS was 35.6mm diameter core drilling. Drill core was not orientated.
Drill sample recovery	 Method of recording and assessing core and chip sample recoveries and results assessed. Measures taken to maximise sample recovery and ensure representative nature of the samples. Whether a relationship exists between sample recovery and grade and whether sample bias may have occurred due to preferential loss/gain of fine/coarse material. 	 Historical Drilling Outokumpu drill recoveries are not known. Kingsrose observed select archived historical drill core and the drill core was intact with no material zones of core loss observed. Scandinavian Highlands AS drill recoveries were recorded in drill logs and demonstrate high (>95%)



Criteria	JORC Code explanation	Commentary
Logging	 Whether core and chip samples have been geologically and geotechnically logged to a level of detail to support appropriate Mineral Resource estimation, mining studies and metallurgical studies. Whether logging is qualitative or quantitative in nature. Core (or costean, channel, etc) photography. The total length and percentage of the relevant intersections logged. 	 core recoveries. Method of recording sample recovery is not known. Observations on historic drill core during Kingsrose's due diligence work indicates that the drill core is very competent, and recoveries were generally above 95%. However not all mineralised intervals have been observed by Kingsrose and further re-logging of historic drill core is required. The relationship between historical sample recovery and grade has not been reported. Historical Drilling Drill core samples were previously logged to a basic level of geological detail. Future drilling will be required to obtain the level of detail to support appropriate Mineral Resource estimation, mining studies and metallurgical studies. Historical logging was qualitative. There is no photographic record of historic core. All historic drill core (100%) was logged by
Sub- sampling techniques and sample preparation	 If core, whether cut or sawn and whether quarter, half or all core taken. If non-core, whether riffled, tube sampled, rotary split, etc and whether sampled wet or dry. For all sample types, the nature, quality and appropriateness of the sample preparation technique. Quality control procedures adopted for all subsampling stages to maximise representivity of samples. Measures taken to ensure that the sampling is representative of the in situ material collected, incl. for instance results for field duplicate/second-half sampling. Whether sample sizes are appropriate to the grain size of the material being sampled. The nature, quality and appropriateness of the assaying and laboratory procedures used and whether the technique is considered partial or total. For geophysical tools, spectrometers, handheld XRF instruments, etc, the parameters used in determining the analysis incl. instrument make and model, reading times, calibrations factors applied and their derivation, etc. Nature of quality control procedures adopted (eg standards, blanks, duplicates, external laboratory checks) and whether acceptable levels of accuracy 	 Outokumpu Oy and Scandinavian Highlands AS. Historical Sampling Historical operators used a mechanical splitter to split the historic drill core. Splitting the core does not result in exact halves being produced and may introduce some uncertainty as to the representivity of the historic sampling. Quality control procedures employed by historical operators are not available. No results of duplicate or second-half sampling are reported by historical operators and it is not known if this was completed. Historical sample sizes are considered appropriate to the grain size of the material being sampled. Historical Drilling The details of historic assaying and laboratory procedures are not known. Quality control procedures employed by Outokumpu Oy are not known and it is not possible to determine the levels of accuracy and precision for historic assays reported. Verification sampling by Kingsrose is required to ascertain the reliability of historic assays.



Criteria	JORC Code explanation	Commentary			
	(ie lack of bias) and precision have been	Magnetotelluric Data			
	established.	The Magnetotelluric survey was using the below configuration as part of Quantec's SPARTAN MT system:			
		Scope	Spartan MT		
		Data Components	MT Resistivity		
		Layout Configuration	MT Soundings (Exy Hxyz)		
		Acquistion Units	RT-160 (10 units - 6 channels each)		
		Receiver Layout	"+" shaped layout		
		Electrode Deployment	Nonpolarizable plates		
		Coil Deployment	MTC 150/180 Broadband		
		RX & Remote Synchronisation	GPS clock (10 is accuracy)		
		LF Time Series Sampling	LF1: 1,000 sample/s; LF2: 120 sample/s		
		LF Read time	Minimum of 14 hrs continuous measurement		
		HF Time Series Sampling	HF1: 48,000 sample/s; HF2: 12,000 sample/s		
		HF Read Time	HF1: 3 runs of 30 secs/hr; HF2: 6 runs of 4 minutes/hr		
		HF Duration Time	Overnight measurement		
		Frequency Bandwidth	10kHz to 0.001Hz		
		Quality control included a document format summari culture,acquisition parame processing report in Word summarizing: data quality	pophysicist and repeat nducted where necessary. field report in Word zing the field set up, ters, and field conditions. A		
Verification of sampling and assaying	 The verification of significant intersections by either independent or alternative company personnel. The use of twinned holes. Documentation of primary data, data entry procedures, data verification, data storage (physical and electronic) protocols. Discuss any adjustment to assay data. 	 core has been observe presence of disseminat mineralisation compose chalcopyrite and pyrrho mineralised intervals co intervals reported in his There are no twin holes Historical data was reco 	are pending. Historical drill d and confirms the ted to massive sulphide ed of pentlandite, ptite. The observed sulphide prrespond with mineralised storical assay sheets.		
		There has been no adju	ustment to assay data.		



Criteria	JORC Code explanation	Commentary
Location of data points	 Accuracy and quality of surveys used to locate drill holes (collar and down-hole surveys), trenches, mine workings and other locations used in Mineral Resource estimation. Specification of the grid system used. Quality and adequacy of topographic control. 	 Methodology and quality of surveys used to locate historical drill holes, trenches and mine workings are not known. However, several historical drill holes have been located in the field using handheld GPS at the correct locations indicated in historical reports. The grid system used is ETRS89, Zone 33. Topographic control is by publicly available LIDAR mapping data and is considered adequate for reporting of Exploration Results.
Data spacing and distribution	 Data spacing for reporting of Exploration Results. Whether the data spacing and distribution is sufficient to establish the degree of geological and grade continuity appropriate for the Mineral Resource and Ore Reserve estimation procedure(s) and classifications applied. Whether sample compositing has been applied. 	 Historical exploration drill holes were located 20 to 150 m apart. No Mineral Resource or Ore Reserve estimations are being reported. No sample compositing has been applied. Magnetotelluric Data Nominal site spacing of 200 metres for 65 sample sites No sample compositing
Orientation of data in relation to geological structure	 Whether the orientation of sampling achieves unbiased sampling of possible structures and the extent to which this is known, considering the deposit type. If the relationship between the drilling orientation and the orientation of key mineralised structures is considered to have introduced a sampling bias, this should be assessed and reported if material. 	 Historical drilling was angled perpendicular to the mapped mineralisation at surface to achieve unbiased sampling. Given the early stage of exploration Rånbogen the true width of mineralisation cannot be estimated. Localised deviations in the dip and strike of mineralisation may cause overestimation of true thicknesses given the early stage of exploration, and future drilling is required to better understand the morphology of the deposit. Geophysical surveys were oriented normal to lithological contacts and mineralisation, where possible.
Sample security	The measures taken to ensure sample security.	 Historical procedures to ensure sample security are not known. Kingsrose verification sampling was performed by Kingsrose employees in a secure logging facility, and samples were shipped by courier in sealed containers to the sample preparation laboratory. Samples are checked on arrival for signs of tampering before being accepted into the custody of the laboratory. Geophysical surveys were oriented normal to the strike of geological contacts and inferred mineralised zones where possible.
Audits or reviews	 The results of any audits or reviews of sampling techniques and data. 	There have been no audits of drilling sampling techniques and data.Electromagnetic data was processed



Section 2 Reporting of Exploration Results

(Criteria in this section apply to all succeeding sections)

Criteria	JORC Code explanation	Commentary
 Mineral tenement and land tenure status Type, reference name/number, location and ownership incl. agreements or material issues with third parties such as joint ventures, partnerships, overriding royalties, native title interests, historic sites, wilderness or national park and environmental settings. The security of the tenure held at the time of reporting along with any known impediments to obtaining a licence to operate in the area. 	 SRH Joint Venture Agreement The project comprises five contiguous licences totalling 28km², located in Nordland County, northern Norway. The exploration licences were granted in March 2019 and expire March 2026, with potential for up to 3 year extension on application (March 2029) The exploration licences are registered to Narvik Nikkel AS, with a 10% beneficial interest owned by GEMC and 90% by NArvik Nikkel AS. Four royalties totalling 3.5 % in place comprising 1 % NSR held by Chincherinchee Pty; 1 % NSR purchased by GEMC for 3.3m shares in July 2021; 1 % NSR purchased by Electric Royalties for 2m shares and \$100k cash, and 0.5% state royalty To conduct exploration there is a 'duty to notify' requirement in accordance with the Norwegian Mining Act: Non-invasive surface work involves a one week notification (e.g. geophysics, soil/stream/chip sampling) and invasive work requires a two month notification period (e.g. drilling, trenching). The notification period (e.g. drilling, trenching). The notification is sent to the municipality, county municipality and county governor. The project is operated under a JV with the following milestones in place: 	
		CompletionMilestoneConsiderationFirstThe incorporation of the JV Company with an issued capital of 90,000 JV Company shares with:10,000 JV Company shares will be issued and allotted to the Company shares issued and allotted to SRH; and10,000 JV Company (First Milestone Shares) on payment by Kingsrose of NOK 140,000 into the capital of JV Company shares issued and allotted to SRH; and



Criteria	JORC Code explanation	Commentary		
		Second (For 51% of shares in JV	GEMC; and SRH and GEMC transfer each of the Exploration Licences to the JV Company, (First Milestone). Kingsrose (or a related body corporate) (Manager),	A\$30,000 to be paid by the Company to SRH. 94,617 JV Company shares will be issued and
		Company)	 incurring expenditure of at least A\$3 million (minus the Licence Fees Amount) within 3 years from the date of First Completion including not less than: A\$1 million to include 2,000 metres of drilling by 31 December 2023; and 3,000 metres of drilling and preliminary metallurgist test work by 31 December 2024, (Second Milestone). 	allotted to the Company. 10,513 JV Company shares will be issued and allotted to GEMC. 1,000,000 KRM Shares will be issued and allotted to SRH.
		Third (For 65% of shares in JV Company)	Expenditure by the Manager of at least an additional \$4 million within 2 years following Second Completion	103,391 JV Company shares will be issued and allotted to the Company. 3,500,000 KRM Shares



Criteria	JORC Code explanation	Commentary		
			(Third Milestone)	will be issued and allotted to SRH. \$250,000 to be paid by the Company to SRH.
		Fourth (For 75% of shares in JV Company)	Expenditure by the Manager of at least an additional \$8 million within 3 years following Third Completion (Fourth Milestone)	10,000 JV Company shares will be issued and allotted to the Company. A cash payment of \$750,000 to be paid by the Company to SRH.
		 totalling 183 northern Nor granted in M potential for Via an arm's acquire 1000 making A\$3 and b) makin A\$100,000 a A\$150,000 c option period Kingsrose w 	comprises 19 contig km ² , located in Norc rway. The exploratio lay 2022 and expire up to 3 year extensi length transaction, % interest in the Rår 0,000 cash payment ng another cash pay and spending a minin on exploration during d. Upon exercise of t ill:	lland County, n licences were May 2029, with on on application. Kingsrose can ha project by a) upon execution ment of num of a 12-month the option,
		the Project. after closing purchase 0.5	X with a 2.5% NSR r On or before the eig , Kingsrose has the 5% of the NSR on th A\$1,200,000.	hth anniversary option to
		will spend ac A\$150,000 b by the third a fourth annive	its interest in the Productional exploration dditional exploration by the second annive anniversary, and A\$: ersary of the agreem A\$1,000,000 in exp S.	expenditures of ersary, A\$350,000 350,000 by the eent, respectively,
		payments of	eive annual advance A\$25,000 comment of the agreement, w	cing on the third



Critoria		Commentary
Criteria	JORC Code explanation	Commentary payment increasing 10% each year thereafter (but capped at an annual payment of A\$75,000) A milestone cash payment of A\$250,000 will be
		 A milestone cash payment of A\$250,000 will be made to EMX upon completion of the first 10,000 meters of drilling at the Project.
		 An additional milestone cash payment of A\$500,000, will be made to EMX upon disclosure of a maiden resource.
Exploration done by other	 Acknowledgment and appraisal of exploration by other parties. 	1880-2002: Historical exploration and mining
parties	other partico.	The following is summarised from Jebens, 2013:
		 Small scale artisanal mining at Råna dates back to 1880.
		 Between 1915 and 1937, 1299 meters of drilling was completed by Bjørkåsen Gruber and Raffineringsverket Kristiansand.
		 A 700 metre drift and 4035 metres drilling was completed during the Second World War (operator unknown)
		 Between 1970-1975 Stavanger Steel and the Norwegian Geological Survey (NGU) completed 24,743 metres of drilling and 'geophysical surveys'
		 In 1989 Nikkel og Olivin AS, a private Norwegian company, commenced mining
		 In 1993 Outokumpu bought Nikkel og Olivin AS and operated the mine until it closed in 2002.
		• The mine is reported to have produced 8.5 Mt at 0.52% Ni in total.
		2002-2007: Exploration
		 In 2004 the project was explored by Scandinavian Highlands AS, a private company. Work included a 185 line km SkyTEM geophysical survey, 2km² ground magnetic survey, 4000 soil samples and 400 rock chip samples
		 In 2006 Scandinavian Highlands AS completed 17 diamond drill holes for 3982.90 metres at the Rånbogen and Arnes prospects.
		2019-2022
		 In 2019 Scandinavian Resource Holdings acquired the exploration rights to 25km² of the Råna intrusion including the Bruvann mine, Rånbogen and Arnes prospects.
Geology	 Deposit type, geological setting and style of mineralisation. 	 The Råna intrusion (436.9 +1 -2 Ma) is a large (~11km east to west x 9km north to south, in total, approximately 70 km²) mafic-ultramafic intrusion 3,800m thick emplaced into argillaceous metasediments during the Scandian orogeny.
		The Råna intrusion morphology shows internal characteristics that are consistent with a conduit-



Criteria	JORC Code explanation	Commentary
		style of emplacement such as possible compartmentalisation into separate "sub-sills" defined by zones or screens of xenoliths.
		• The upper parts of the intrusion appear to be more massive in their character, thicker and possibly more laterally extensive than the lower, more ultramafic section. The intrusion has several indicators of emplacement as a relatively aqueous magma, including ubiquitous phlogopite, melt patches, and anastomosing veins and pegmatites.
		 Sulphide mineralisation is located at several localities forming isolated bodies within the lower part of the intrusion. Mineralisation occurs as disseminated, net textured semi-massive and massive styles, composed of pyrrhotite, chalcopyrite and pentlandite. Rare pentlandite loops are observed in the massive mineralisation.
		• Mineralisation at the Bruvann mine occurs over a zone of at least 600 by 500 by 500 metres at the contact between peridotite-pyroxenite and the gneiss footwall, locally compartmentalised into the intrusion as large xenoliths.
		 Rånbogen is defined by a 1.4km long zone of anomalous nickel-copper in soils which coincides with several mapped zones of ultramafic sills and outcropping zones of massive and disseminated sulphide mineralisation. Historical rock chip sampling from this prospect includes 30 samples exceeding 1% Ni and up to 2.3% Ni, coincident with shallow conductors identified from the 2006 SkyTEM survey. In 2006, the southeastern part of the Rånbogen prospect was drilled by SRH with 10 holes totalling 2431.4 metres. All holes intercepted disseminated sulphide mineralisation with narrow zones of massive sulphide which remain open. At both prospects, mineralisation occurs from surface and is largely unweathered with only localised zones of minor oxidation. The intrusion is largely non-deformed and unaltered, with only localised patchy actinolite- tremolite alteration in pyroxenite units.
Drill hole Information	 A summary of all information material to the understanding of the exploration results incl. a tabulation of the following information for all Material drill holes: 	 Kingsrose has not completed any drilling at the property.
	 easting and northing of the drill hole collar 	
	 elevation or RL (Reduced Level – elevation above sea level in metres) of the drill hole collar 	
	 dip and azimuth of the hole 	
	 down hole length and interception depth 	
	 hole length. 	
	 If the exclusion of this information is justified on the basis that the information is not Material and 	



Criteria	JORC Code explanation	Commentary
	this exclusion does not detract from the understanding of the report, the Competent Person should clearly explain why this is the case.	
Data aggregation methods	 In reporting Exploration Results, weighting averaging techniques, maximum and/or minimum grade truncations (eg cutting of high-grades) and cut-off grades are usually Material and should be stated. Where aggregate intercepts incorporate short lengths of high-grade results and longer lengths of low grade results, the procedure used for such aggregation should be stated and some typical examples of such aggregations should be shown in detail. The assumptions used for any reporting of metal equivalent values should be clearly stated. 	 Significant intercepts from historic drill holes are reported as weighted averages. Significant intercepts are reported using a lower cut off of 0.2 % nickel. No metal equivalent values are reported.
Relationship between mineralisation widths and intercept lengths	 These relationships are particularly important in the reporting of Exploration Results. If the geometry of the mineralisation with respect to the drill hole angle is known, its nature should be reported. If it is not known and only the down hole lengths are reported, there should be a clear statement to this effect (eg 'down hole length, true width not known'). 	 All intercepts are reported as downhole lengths. At the Rånbogen prospect, the geometry of mineralised zones are not well understood due to the early stage of exploration and only down hole length is reported. True width is not known.
Diagrams	 Appropriate maps and sections (with scales) and tabulations of intercepts should be included for any significant discovery being reported. These should include, but not be limited to a plan view of drill hole collar locations and appropriate sectional views. 	Maps and sections are provided in the body of the report.
Balanced reporting	• Where comprehensive reporting of all Exploration Results is not practicable, representative reporting of both low and high-grades and/or widths should be practiced to avoid misleading reporting of Exploration Results.	 Significant intercepts from historical drilling have been reported. The historical drilling results were used to justify historical mining which occurred from 1989 to 2002.
Other substantive exploration data	Other exploration data, if meaningful and material, should be reported incl. (but not limited to): geological observations; geophysical survey results; geochemical survey results; bulk samples – size and method of treatment; metallurgical test results; bulk density, groundwater, geotechnical and rock characteristics; potential deleterious or contaminating substances.	 Production from Bruvann Mine is reported to have totalled 8.5 Mt @ 0.5 % Ni, 0.1 % Cu and 0.03 % Co from approximately 25km of underground workings, with life of mine recoveries reported as 74 % Ni, 85 % Cu and 62 % Co.
Further work	 The nature and scale of planned further work (eg tests for lateral extensions or depth extensions or large-scale step-out drilling). Diagrams clearly highlighting the areas of possible extensions, incl. the main geological 	 Kingsrose intends to complete mapping, relogging of historical drill core and pXRF analysis of surface exposures and historical drill core in order to build a 3D geological and lithogeochemical model of the intrusion.



Criteria	JORC Code explanation	Commentary
	interpretations and future drilling areas, provided this information is not commercially sensitive.	 A minimum of 2000 metres drilling is required to be completed before the end of December 2023 to maintain the SRH JV agreement
		 Kingsrose has signed a 5000 m diamond drill contract with Norse Drilling for the Råna project. Drilling is currently in progress.
		• Follow up geophysical surveys including ground EM and downhole EM are planned.