

Figure 1 showing AMS' resource block model for Toral as a 3D view looking north, by Zn Equivalent grade

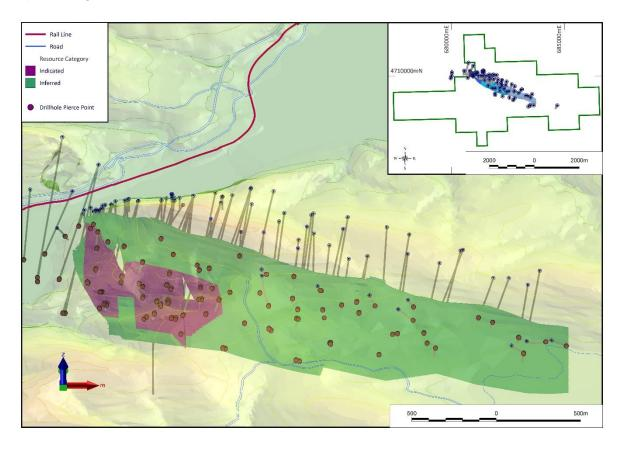


Figure 2: showing AMS' resource block model for Toral as a 3D view looking north, by resource category

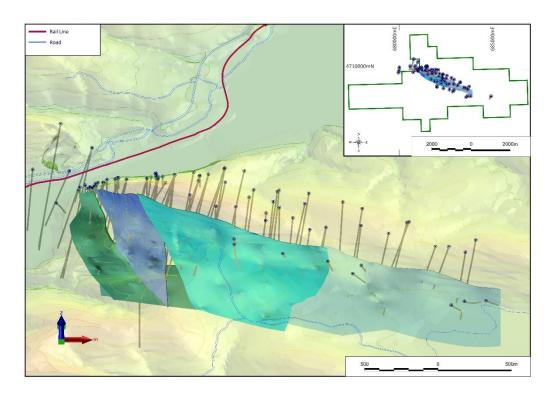


Figure 3: Mineralisation wireframes, looking north

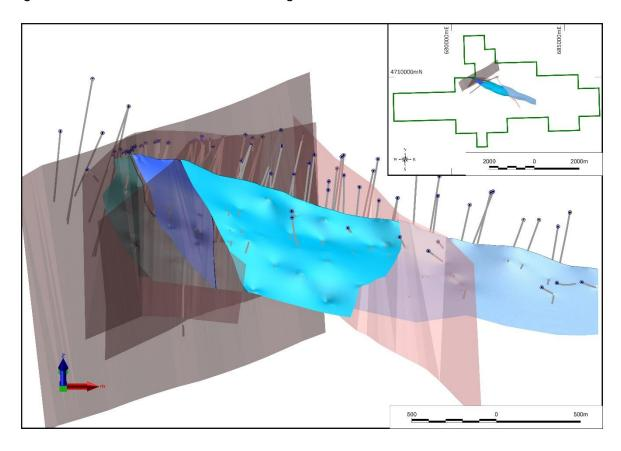


Figure 4: Mineralisation wireframes with major fault surfaces

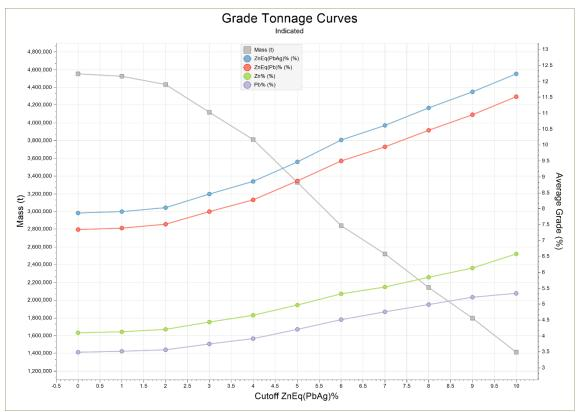


Figure 5: Grade Tonnage Curves Inferred, tonnage based on Zn equivalent with Pb and Ag credits

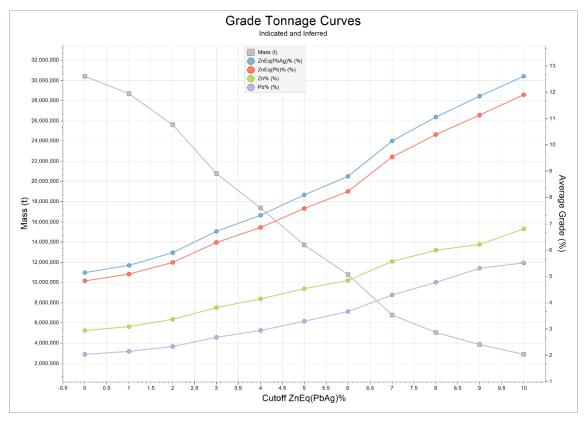


Figure 6: Grade Tonnage Curves Indicated Resources, tonnage based on Zn equivalent with Pb and Ag credits